CITY OF CREEDMOOR

Property Street Address

Driveway Type Residential	Commercial	Industrial	□ Church/School	□ Other
----------------------------------	------------	------------	-----------------	---------

Proposed Driveway

Proposed width _____ feet, centerline located _____ feet / miles north/south/east /west of the intersection of

_____ and _____ . Proposed pipe material _____: Diameter _____ inches; Length _____ feet.

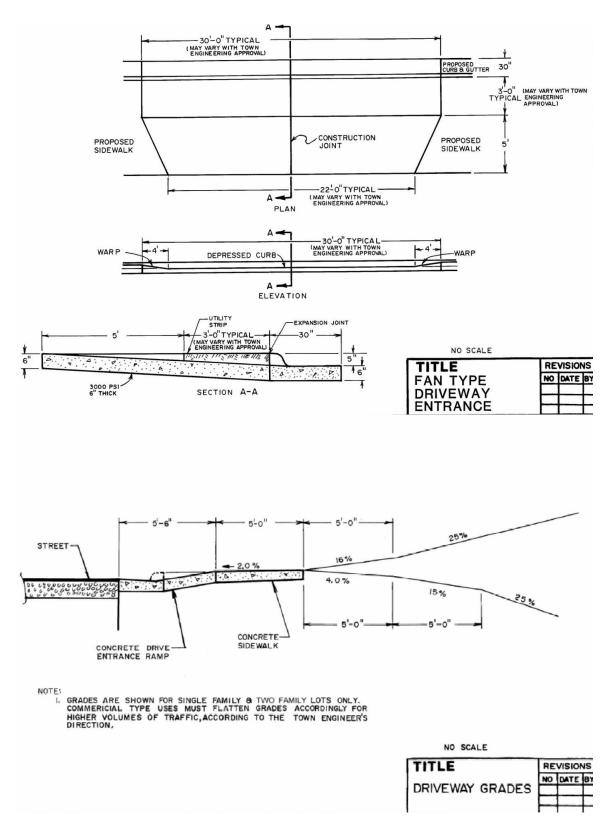
Agreement

- I, the undersigned applicant, on behalf of the named property owner, request permission to construct driveway(s)
- on public right-of-way at the above location(s) and agree to the following:
- 1. To construct driveway(s) in absolute conformance with current City standards and approved plans as applicable:
- 2. To provide necessary sight distance easements if deemed necessary by the City;
- 3. To promptly repair areas disturbed by construction in City right-of-ways;
- 4. To provide and be responsible for work zone traffic control measures in and adjacent to City right-of-ways in conformance with guidelines established by the City of Creedmoor;
- 5. To maintain driveway(s) in a manner so as not to interfere with or endanger public travel;
- 6. To indemnify and save harmless the City of Creedmoor from all damages and claims for damage that may result from this construction;
- 7. To notify the City's Department of Public Works not less that 48 hours prior to beginning work.

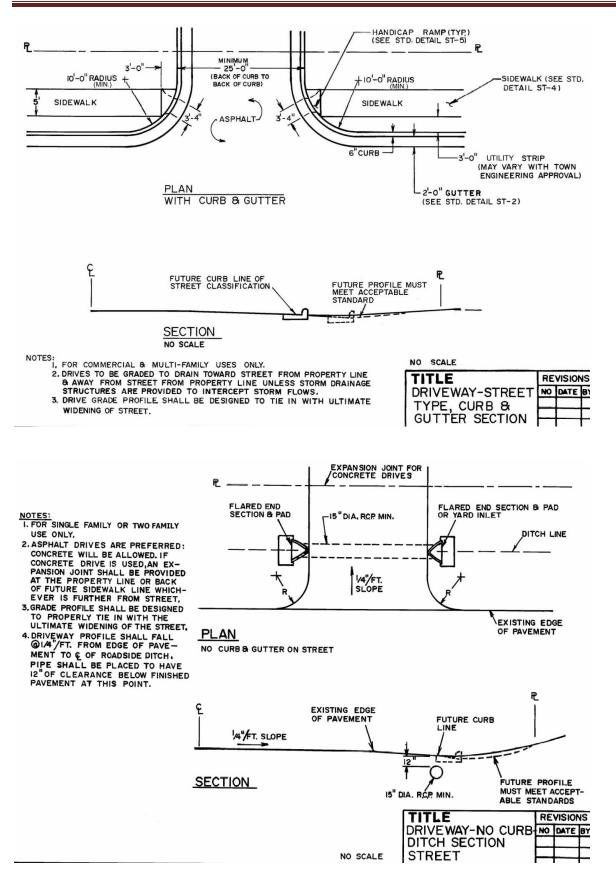
I agree that the City of Creedmoor will assume no responsibility for any damages that may be caused to such facilities, within the public right-of-way limits, in carrying out its construction. I understand that any permit issued based on this application becomes void if construction of the driveway(s) is not completed within six (6) months of the approval date shown on the permit.

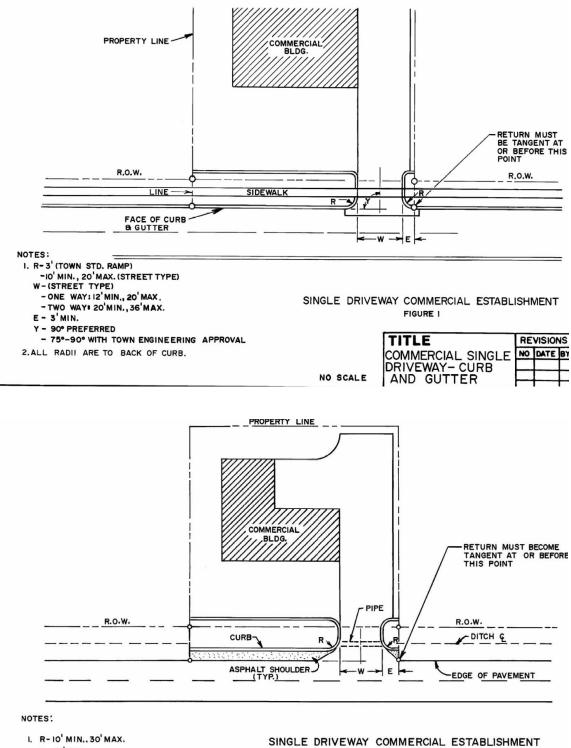
Property Owner:	Applicant:	
Mailing Address:		
Phone:	Email:	
Property Owner Signature	Date:	
	Date:	
 In addition to this application, Provide a sketch of proposed driveway(s) or attach site plans. the following information: Locations of existing and proposed changes to public right of driveway(s) and nearest street intersections adjacent to the pr Existing & proposed buildings, walls, fences, pipes/culverts, North arrow and applicable dimensions (driveway width, turn Recommended scale is 1" = 20". Please indicate if drawing i 	Sketch the proposed Driveway(s) to clearly show way, including lane widths in addition to proposed operty. signs, utility poles, water meters, landscaping, etc. n radii, sight triangles, etc.) s not to scale.	
Street, Creedmoor NC 27522. Call (919)764-1058 for addition		
Internal Use Only		
Authorized Signature:	Date:	
2.) Community Development	:	
Authorized Signature:	Date:	
Permit #		

DRIVEWAYS



CITY OF CREEDMOOR





E- 10' MIN.

W- ONE WAY. , 12' MIN., 20' MAX.

- TWO WAY., 20' MIN., 36' MAX.

2. ALL RADII ARE TO BACK OF CURB.

NO SCALE

FIGURE 3

	REVISIONS		
COMMERCIAL SINGLE	NO	DATE	Bì
DRIVEWAY - DITCH	_		
SECTION	-		⊢

